

State Road 714/SW Martin Highway
from east of SW Stuart West
Boulevard to west of Citrus
Boulevard
Resurfacing, Restoration and
Rehabilitation (RRR) Project
FPID: 448446-1-52-01

Public Information Meeting
December 17, 2024
THE PRESENTATION WILL BEGIN AT 5:30 P.M.





State Road 714/SW Martin Highway
from east of SW Stuart West
Boulevard to west of Citrus
Boulevard
Resurfacing, Restoration and
Rehabilitation (RRR) Project
FPID: 448446-1-52-01

Public Information Meeting December 17, 2024





SINGLE, OVERARCHING PLAN



GUIDES FLORIDA'S TRANSPORTATION FUTURE



FOUNDATION FOR FLORIDA'S WORK PROGRAM



UPDATED EVERY 5 YEARS



COLLABORATIVE EFFORT WITH **PUBLIC AND PRIVATE PARTNERS**Upcoming **Regional Workshops, Focus Group Meetings, Virtual Statewide Webinars,** and more!







Get Engaged Today!

FloridaFTP.com

Agenda

- 1. Introductions
- 2. General Information
- 3. Non-Discrimination Policy and Rules of Engagement
- 4. Project Location and Overview
- 5. Proposed Improvements
- 6. Construction Impacts
- 7. Project Schedule and Cost
- 8. Questions and Answers
- 9. Closing and Contact Information

Meet the Team



Maria Formoso, P.E., P.M.P.
FDOT Project Manager
FDOT Design Office



Fernando Gomez, P.E.Consultant Project Manager
AllBright Engineering Inc.



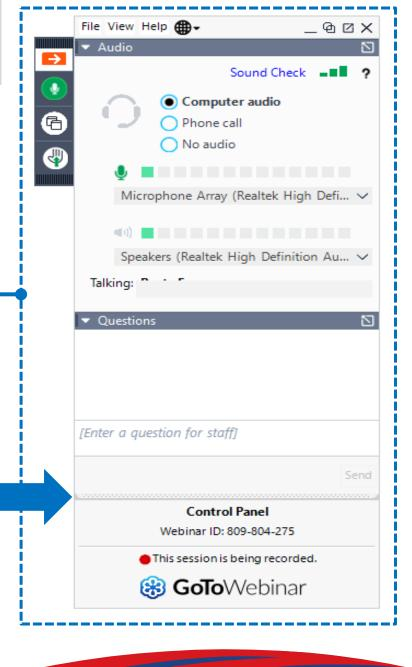
Erik Salgado, P.E.Engineer of Record
AllBright Engineering Inc.



Lauren Hatchell
Community Outreach Specialist
Media Relations Group, LLC

GoToWebinar Control Panel



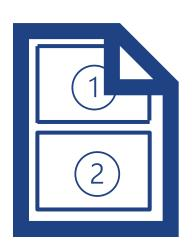


For Dial-In by Phone Attendees

Dial-in attendees are 'listen only'



If you requested or downloaded the presentation



Paper copy of presentation



slide number

https://www.d4fdot.com/tcfdot/state_road_714_martin _highway_roadway_design_improvements.asp

To report a technical issue...



Type in

Question box on

GoToWebinar

Control Panel



Send an email to manny@graph-code.com



Call (786) 352-4351

Written Comments and Questions

Multiple ways to submit:

- Online using GoToWebinar
 Type your comment/question in the Question box
- 2. Online at project website
- 3. By email to Project Manager
- 4. By U.S. mail to Project Manager

Project Website

https://www.d4fdot.com/tcfdot/state _road_714_martin_highway_roadway _design_improvements.asp

Project Manager Contact Information

Maria Formoso, P.E., P.M.P.
Florida Department of Transportation
3400 West Commercial Boulevard
Fort Lauderdale, FL 33309
(954) 777-4677
Maria.Formoso@dot.state.fl.us


Oral Comments and Questions

Multiple ways to submit:

- Online using GoToWebinar
 Please unmute yourself when called upon
- 2. By phone, after the meeting



About Your Comments and Questions



All comments and questions are part of the **Public Record**.



Please submit your comments and questions by January 3, 2025



All registrants will receive a link to the meeting recording.

Public Meeting - Public Notice









Project Documents



Draft project documents are available for public review at the following location and online.

Physical Location

Florida Department of Transportation, District Four 3400 West Commercial Blvd. Fort Lauderdale, FL 33309



Project Website

https://www.d4fdot.com/tcfdot/st ate_road_714_martin_highway_ro adway_design_improvements.asp



Non-Discrimination Policy and Rules of Engagement

Title VI of the Civil Rights Act of 1964

Title VI Compliance

Public participation is solicited without regard to race, color, national origin, age, sex, religion, disability, or family status. Persons wishing to express concerns relative to FDOT compliance with Title VI may do so by contacting:

Sharon Singh Hagyan

District Four Title VI Coordinator

3400 West Commercial Boulevard

Fort Lauderdale, Florida 33309

954.777.4190

Sharon.SinghHagyan@dot.state.fl.us

Stefan Kulakowski

State Title VI Coordinator

605 Suwannee Street

Tallahassee, Florida 32399

850.414.4742

Stefan.Kulakowski@dot.state.fl.us

All inquiries or concerns will be handled according to FDOT procedure and in a prompt and courteous manner.

Rules of Engagement



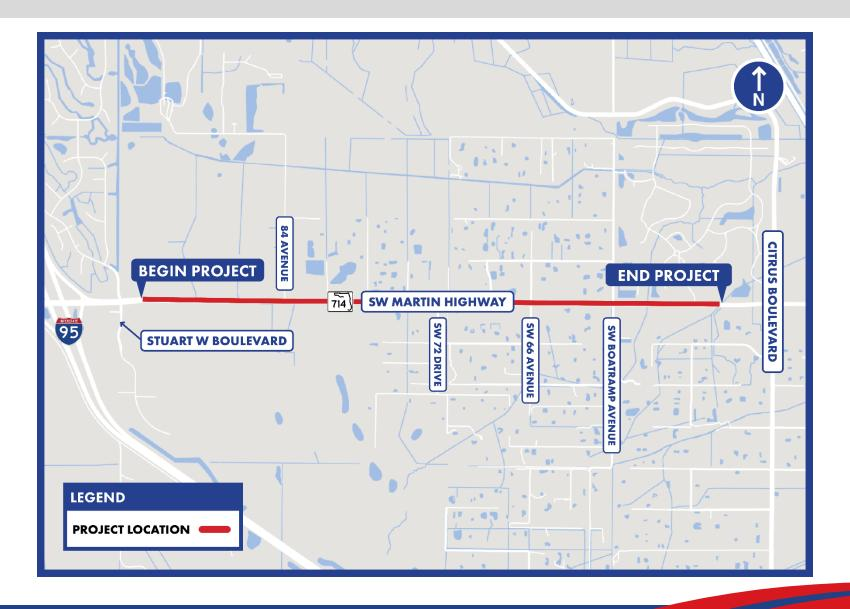




- This Public Meeting is being recorded.
- If you experience technical difficulties, please contact 1-786-352-4351 so that a member of our technical support team may assist you.
- All Virtual (online) attendees will remain muted throughout the Meeting.
- Virtual (online) attendees are also welcome to submit any
 questions/comments using the GoToWebinar control panel at any time or use
 the "Raise Hand" button on your control panel and a member of our team will
 respond to/unmute you during the open discussion.
- All in-person attendees are welcome to submit a question or comment after the presentation, during the open discussion.
- If you are participating via Telephone and have questions/comments, feel free
 to submit them to FDOT Project Manager Maria Formoso, P.E., P.M.P. via
 email after the meeting and a response will be provided.

Project Location and Overview

Project Limits



Project Overview

The purpose of the project is to improve safety along the project limits (SR 714/SW Martin Highway from east of SW Stuart West Boulevard to west of Citrus Boulevard). Key improvements include repaving, restriping, and signage upgrades along the project limits, along with adding turn lanes and highway lighting at SW Boat Ramp Avenue. This is in line with FDOT's commitment to creating a safe transportation network.

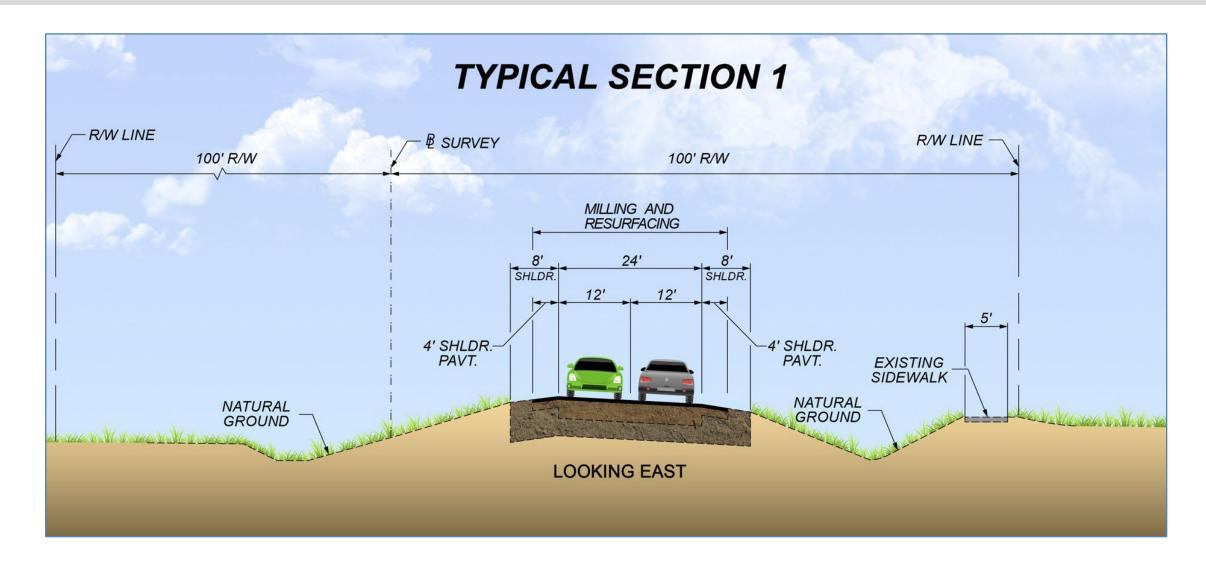
Project Length: 3.43 miles

Project Overview

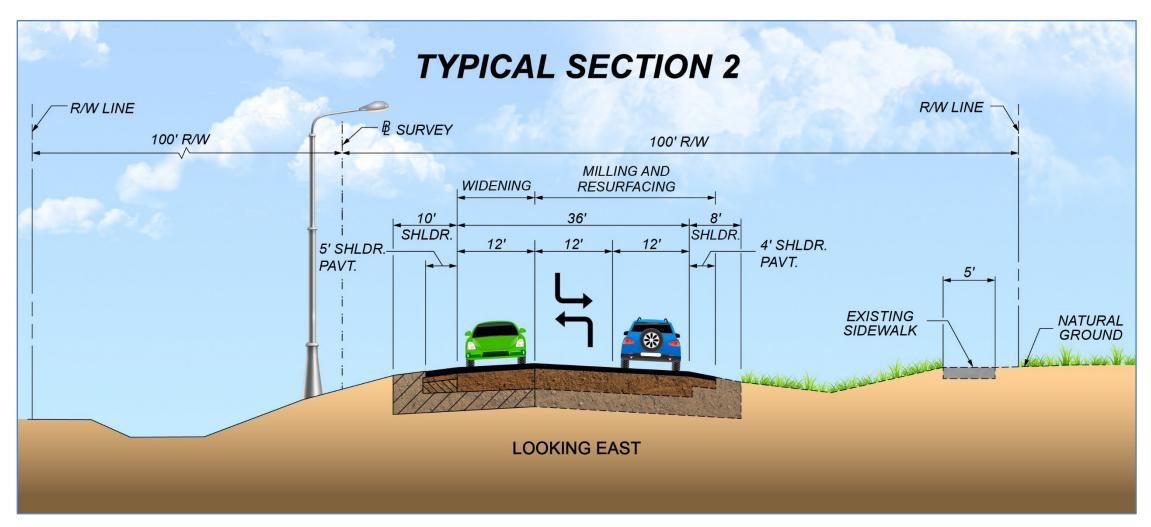
Proposed Improvements:

- Repave and restripe the existing SR 714/SW Martin Highway from east of SW Stuart West Boulevard to west of Citrus Boulevard.
- Upgrade signing and pavement markings along the project limits.
- Widen SW Boat Ramp Avenue to accommodate turn lanes along the eastbound and westbound sides of SR 714/SW Martin Highway to enhance safety.
- Modify highway lighting at SW Boat Ramp Avenue to enhance safety.

Proposed Improvements

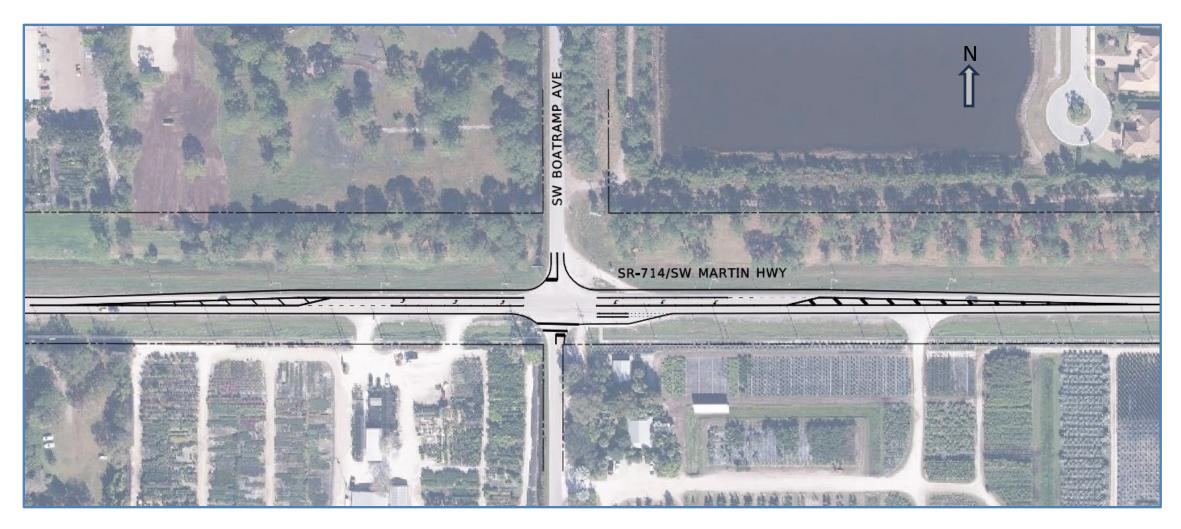


Proposed Improvements



AT BOAT RAMP AVENUE

Proposed Improvements



AT BOAT RAMP AVENUE

Construction Impacts

Construction Impacts

- Temporary lane closures will be required. A flagger operation will be needed for bidirectional traffic on 1 lane.
- Pedestrian traffic will be maintained at all times.
- Work will be done in phases to reduce the effects of construction on the community.
- Access to properties will be maintained during construction.

Construction Impacts





Example of flagger operation

Project Schedule and Cost

Project Schedule and Cost

Estimated Construction Start: Fall 2025

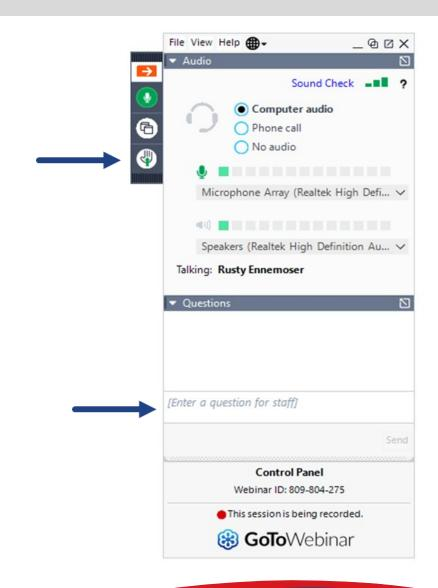
Estimated Completion: Winter 2026

Estimated Construction Cost: \$5.2 Million

Questions and Answers

Questions and Answers

- All in-person attendees are welcome to submit a question or comment
- Virtual (online) attendees are welcome to ask a question or provide a comment, by utilizing the question panel or "Raise Hand" button on the GoToWebinar control panel. Once your microphone is unmuted, please provide your full name first and then your question/comment. Your microphone will remain unmuted until the question/comment has been fully addressed
- If your question is not responded to during the event, a response will be provided in writing following the Public Meeting.



Closing and Contact Information

Contact Information

If you have additional questions, please contact me, Maria Formoso, P.E., P.M.P., FDOT Project Manager at:

Maria.Formoso@dot.state.fl.us



3400 West Commercial Boulevard Fort Lauderdale, Florida 33309



(954) 777-4677 or

Toll Free: (866) 336-8435; Ext. 4677



Safety Message



Thank you!